









International Centre for Theoretical Physics



www.ictp.it

#### Introduction to CRASTE-LF

#### **Anas EMRAN**



Affiliated to UN

African Regional Centre for Space Science and Technology Education- in French Language 'CRASTE-LF' affiliated to UN



#### Royaume du Maroc

Ministère de l'Enseignement Supérieur, de la Recherche Scientifique et de l'Innovation



































The CRASTE-LF was established in Morocco on 23 October 1998



under the initiative of the UNOOSA/UN General Assembly Resolution

- 45/72 of 11 November 1990
- 50/27 of 6 December 1995



#### 13 Member States

Algeria – Cameroon - Cape Verde - Central African Republic - DR Congo - **Côte d'Ivoire** - Gabon Morocco – Mauritania – Niger - **Senegal** – Togo - Tunisia





















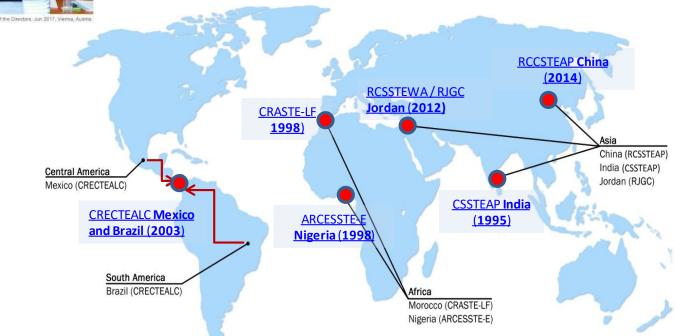








Regional Centres for Space Science and Technology Education (affiliated to the United Nations)



http://www.unoosa.org/oosa/en/ourwork/psa/regional-centres/index.html







Alliance

of Regional centres affiliated to the UN

























### **Objectives of the Centre**

Capacity Building

#### 1. To increase knowledge in Space Sciences and Technologies

- Postgraduate Master
- Short courses, Seminars workshops, conferences

#### 2. To improve the technical competences

- Experts, teachers, decisionmakers
- Hold them informed about technical progress

#### 3. To assist the countries of the region

- Development of endogens capacities in space tools.
- Strengthen the Local and Regional Capacities
- To develop expertise in Space Sciences and Technology.

#### 4. To promote Cooperation between.

- The Developed Countries
- The States Members as well as among these States.

#### 5. Provide advisory services

- To Member States
- To regional institutions that have made the request.

#### 6. Collect and disseminate information related

 To space and space technologies.





























## **Objectives of the Centre**

# Objective 1. To increase knowledge in Space Sciences and Technologies

- Postgraduate Master
- Short courses, Seminars workshops, conferences





















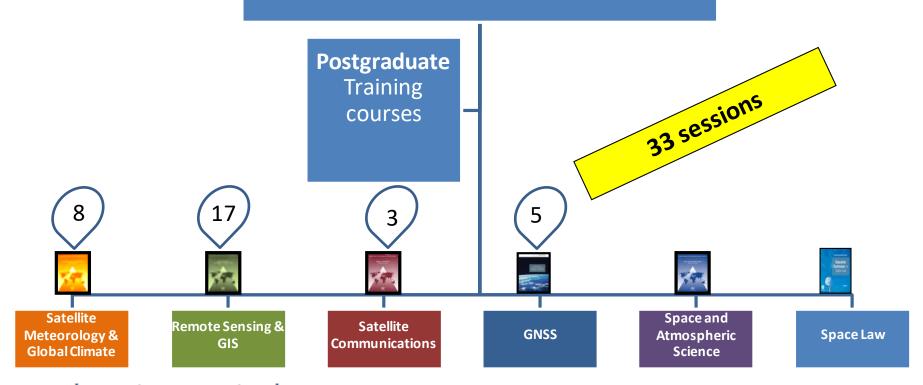








# 1. To increase knowledge in Space Sciences and Technologies



#### **Education Curricula**

Since 1988 the United Nations, through its Programme on Space Applications, has been supporting the establishment of Regional Centres for Space Science and Technology Education, affiliated to the United Nations, in Africa, Asia and the Pacific, Latin America and the Caribbean, and Western Asia.































#### **Postgraduate Training courses**



Remote Sensing & GIS – 17 sessions / 302 trainees



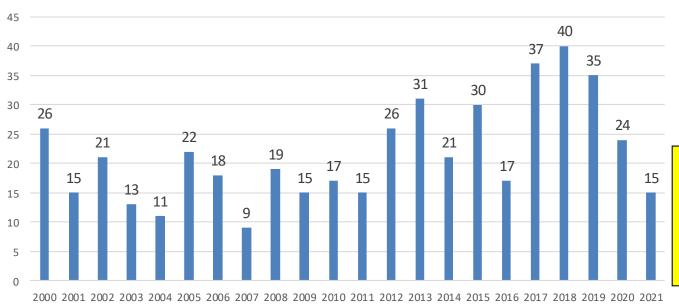
Satellite Meteorology & Global Climate - 8 sessions / 78 trainees



Satellite Communications — 3 sessions / 38 trainees



GNSS (Since 2012) – 5 sessions / 66 trainees



**Since 2000** 33 sessions 483 trainees **22** Countries























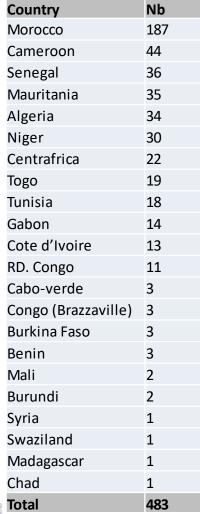


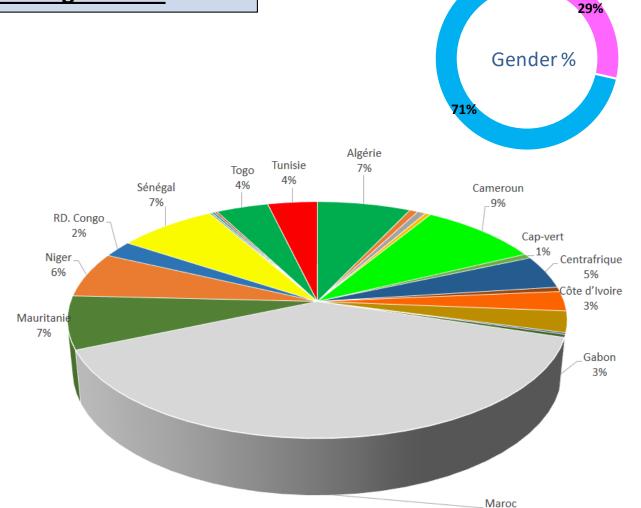


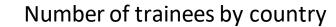




## **Postgraduate Training courses**





























39%









**Since 2012, CRASTE-LF has agreed** its post-graduate training in **partnership with** the faculty of sciences of **Mohammed V University in f Rabat** and the **Agronomic and Veterinary Institute Hassan II** 

#### Each Training Session takes place in 2 phases / in four (04) semesters



Phase I: in CRASTE-LF, theoretical and practical courses, land study and pilot project.



Phase II: achieve the Research Project in their institution (their countries).



**End of phase II**: Defense of Memoire in the Centre





























## **Postgraduate Training courses**







Ministère de l'Enseignement Supérieur, de la Recherche Scientifique et de l'Innovation



الوكالة المغربية للتعاون الدولي

AMCI











































## Theorical class - practical work

































## Field trip

































## Field trip

Géologie du Rif Occidental : coupe Chefchaouen – Oued Laou



























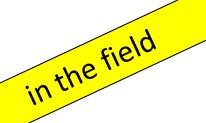




## Field trip

Port industriel Tanger-Med



































## **Participation in scientific events**





























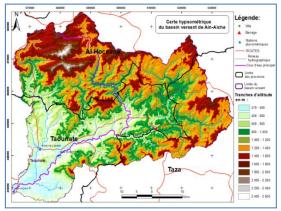






#### **Master's Defense**

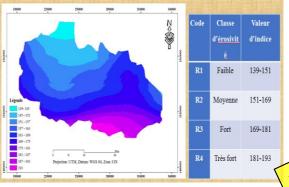






Accéder à ce document en ligne





The defenses of memories















































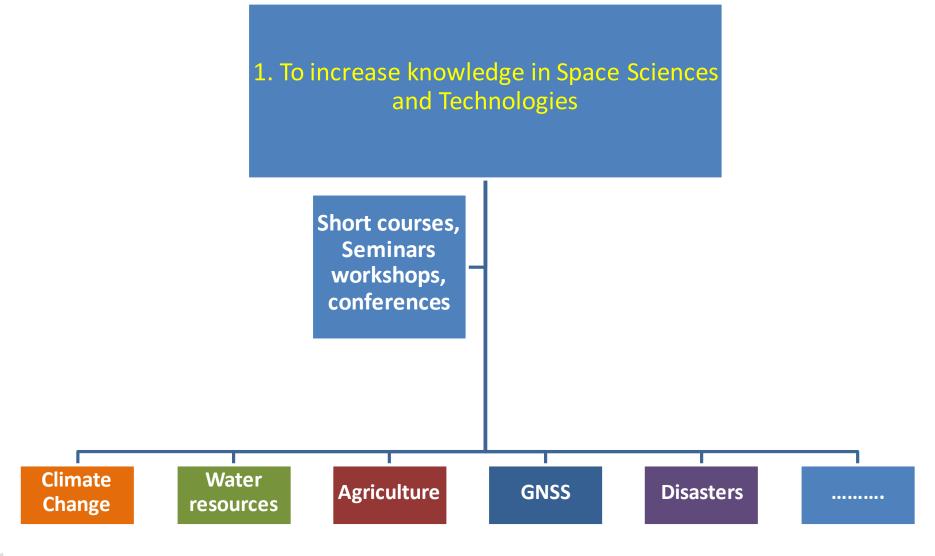




































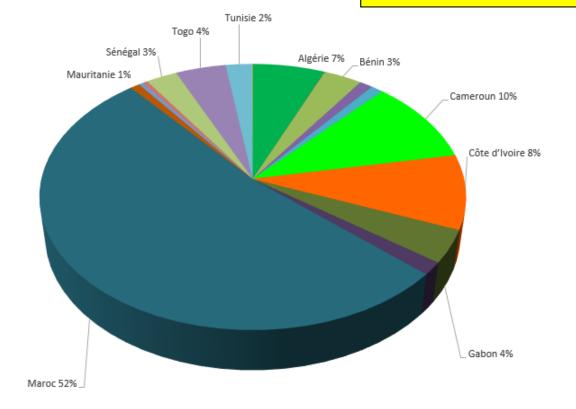






Since 2000
45 <u>activities</u>
3143 trainees
61 Countries

Country	Nb
Morocco	1160
Cameroon	334
Cote d'Ivoire	253
Algérie	183
Niger	150
Togo	133
Tunisia	125
Gabon	124
Senegal	93
Benin	85
Burkina Faso	69
Mauritania	66
Guinea Conakry	50
Centrafrica	23
RD Congo	11
Congo	10
Total	3143

























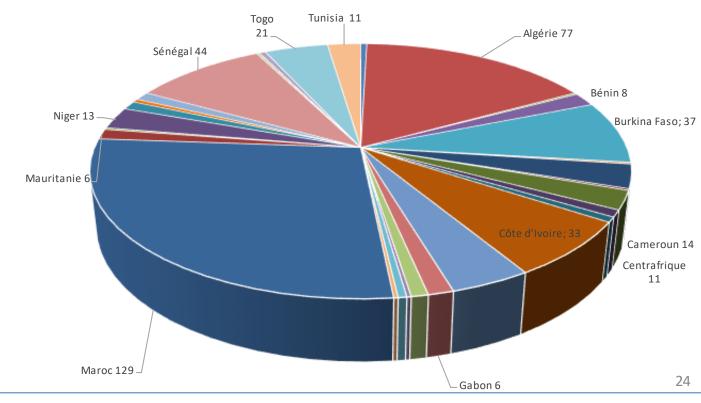








Étiquettes de Nb lignes Morocco 129 Algeria 77 45 Senegal Burkina Faso 37 Cote d'Ivoire 33 21 Togo Cameroon 14 Niger 13 Centrafrica 11 Tunisia 11 Benin Gabon Mauritania Nigeria Guinea Conakry Congo Afrique du Sud Madagascar **RD** Congo Chad **Total général** 465 GNSS activities
11 GNSS activities
465 trainees
29 Countries

































## CNDT-MINRESI (Youndé, Cameroon)



45 participants
3 Countries































### **CURAT-UFHB (Abidjan, Côte d'Ivoire)**

































#### Lomé University (Togo)

































#### AGEOS (Libreville, Gabon)

Workshop Régional sur «La télédétection multi-échelle au service du développement durable : du satellite au drone TMDD» tenu à Libreville-AGEOS (Gabon), du 3 au 6 juillet 2017.







































#### **EMI (Rabat, Morocco)**

Formation de courte durée sur «Les traitements GPS appliqués à l'Ionosphère» tenue à Rabat (Maroc), du 16 au 20 janvier 2017.











































Short Course: 'Global BeiDou Satellite Navigation System (BDS)'

#### **EMI (Rabat, Morocco)**





Formation de courte durée sur le Système Mondial de Navigation par Satellite BeiDou (BDS)

Rabat, Maroc 23 - 26 avril 2018

Détails































#### **EMI (Rabat, Morocco)**

































Regional Workshop: 'GNSS: Foundation and Applications'

(Ouagadougou, Burkina Faso) 9-12 /07/2018





Systèmes Mondiaux de Navigation par Satellite (GNSS) Fondements et Applications

Ouagadougou, Burkina Faso, du 9 au 12 juillet 2018

Détails
































#### Regional Workshop: 'GNSS-Augmentation par satellites (SBAS)'



JPO (Dakar, Senegal) 13-15/11/2018

































#### **UFHB (Givenchy, Côte d'Ivoire)**

49 participants
12 Countries

Formation de courte durée «3<sup>ème</sup> édition de l'école de météorologie de l'espace - IMAO 2017» tenue à Abidjan (Côte d'Ivoire), du 16 au 28 octobre 2017.

Sous le Haut Patronage du Ministère de l'Enseignement Supérieur et de la Recherche Scientifique de la République de Côte d'Ivoire































































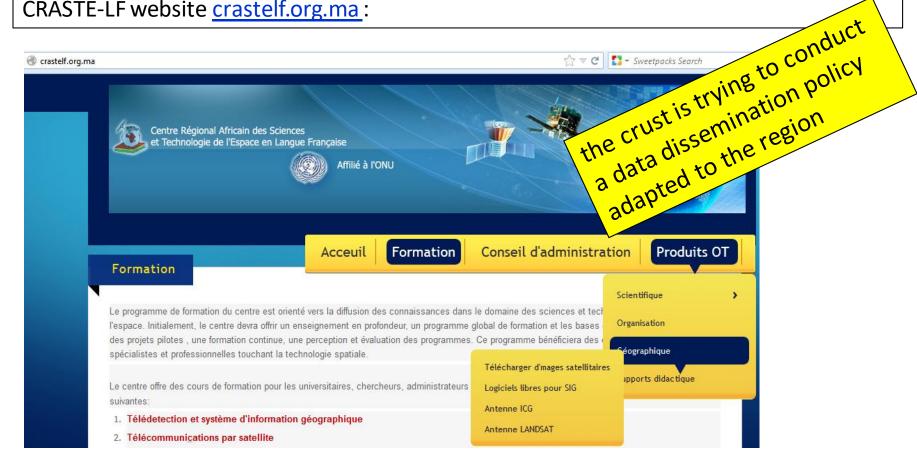




#### The dissemination of CB



- By putting data and educational resources created in the scientific events on the CRASTE-LF website <a href="mailto:crastelf.org.ma">crastelf.org.ma</a>:

























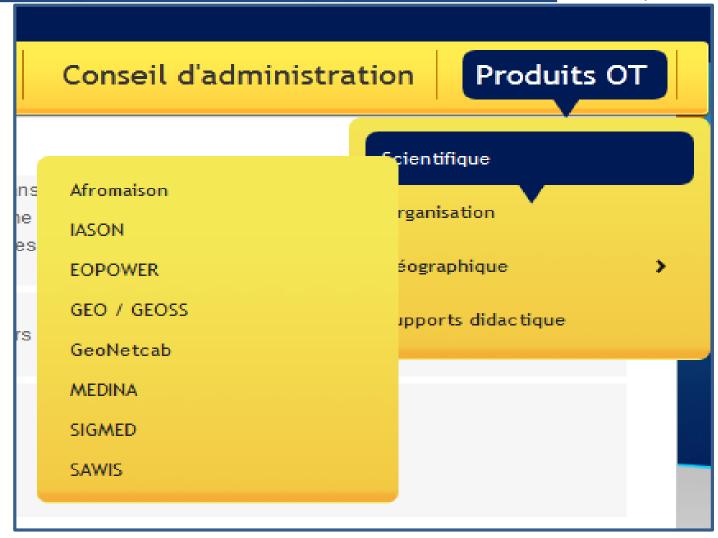








- By establishing the link with other geoportals such as the GEOCAB, GEOSS etc

































#### - By developing Open Geoportal Data































## V

## Participation in some Research Program by promoting for development in

### the African countries











































#### **International**

#### Regional and International organisations







#### **Centres Régionaux**

CSSTE-AP - India

CSSTE-EL - Nigéria

CRECTEALC - Mexique

RCSSTEWA - Jordanie

RCSSTEAP - Chine



Alliance des Centres Régionaux affiliés à l'ONU































#### **International**

#### Regional and International organisations





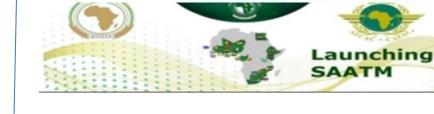














































#### **National**

#### National organisations and institutions















Université Mohammed V de Rabat























































## Thank you





























